TPCG'06 at the University of Teesside

Travelling Instructions to Middlesbrough

Middlesbrough is in the North East of England. (See the various maps at the back of this document)

Middlesbrough Town Centre

The A19 and A66 pass within one mile of Middlesbrough. The University's main entrance and reception is at the intersection of Borough Road and Albert Road.

By car

Middlesbrough is linked to the national road network by the A1, the A19 and the A66 dual carriageways. Visitors should follow signs to the town centre from where the University is signposted.

Car Parking is available in the car park situated next to the Students' Union, accessible from Southfield Road. (see Campus map).

Distances from Middlesbrough in miles:

Town/City	Distance in miles
Birmingham	178
Carlisle	88
Edinburgh	147
Leeds	62
Liverpool	145
London	255
Manchester	116
Newcastle	40

By coach

An extensive National Express coach service operates to and from Middlesbrough Bus Station.

By train

Middlesbrough is just half an hour away by train from Darlington Station, which operates a nationwide service. There are direct trains between Middlesbrough and Newcastle, Manchester and Manchester Airport, Leeds and York. A TransPennine Express service also operates between Middlesbrough and Liverpool.

By air

Durham Tees Valley Airport is 13 miles away from the University. The airport has flight connections to London (Heathrow) and Amsterdam (Schipol), which are major European hubs for international flights. Plus there are scheduled flights to other British and international airports.

Travelling Instructions to The University of Teesside

From Durham Tees Valley Airport

http://www.teessideairport.com/devel/location/index.shtml

By Bus and Rail

exdre

Sky Express service 737 offers direct connections daily to and from Durham Tees Valley Airport and Darlington Train Station, allowing onward connections to Middlesbrough Train Station.

The dedicated bus service is free for air passengers.

Alternatively, Arriva operate a bus service from Durham Tees Valley to Middlesbrough Town Hall: Bus service 20 – Middlesbrough (see timetable)

Ву Тахі

Taxis are available directly outside the terminal building and it will cost approximately £17 to Middlesbrough. Contact 07855 642947, all fares are metered, please call for a quote.

From Middlesbrough Train Station

Ву Тахі

Taxis are available directly outside the train station and will cost approximately $\pounds 2.60$ to the University.

If no taxis are available, ring Boro Taxis on (01642) 226688 or 222333.

On Foot

The train station is only a 5 minute walk from the University along Albert Road (see Middlesbrough map).

Accommodation Information

Delegates staying in University Rooms

Delegates staying in the University Halls of Residence will be allocated a room in Hall 1 of Woodlands Halls on Victoria Road (labelled 'B' on the Campus Map).

Keys are to be collected from the LRC Security Office upon arrival (open 24 hours a day, 13 on the Campus Map).

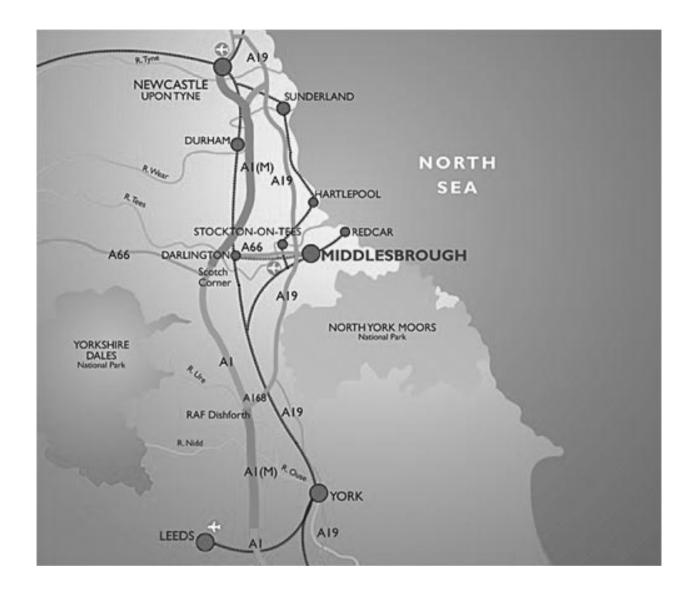
Delegates staying in the Thistle Hotel

The Thistle Hotel is located just off Corporation Road which joins Albert Road at the Town Hall (see Middlesbrough map).

Once delegates have checked in, the University is a short 10 minute walk away.

Informal Reception and Evening Meal (19th June)

A buffet meal will be served from 7.00pm – 10:00pm in the Student Union Gallery Restaurant (21 on the Campus Map) on the 19th June for arriving delegates.



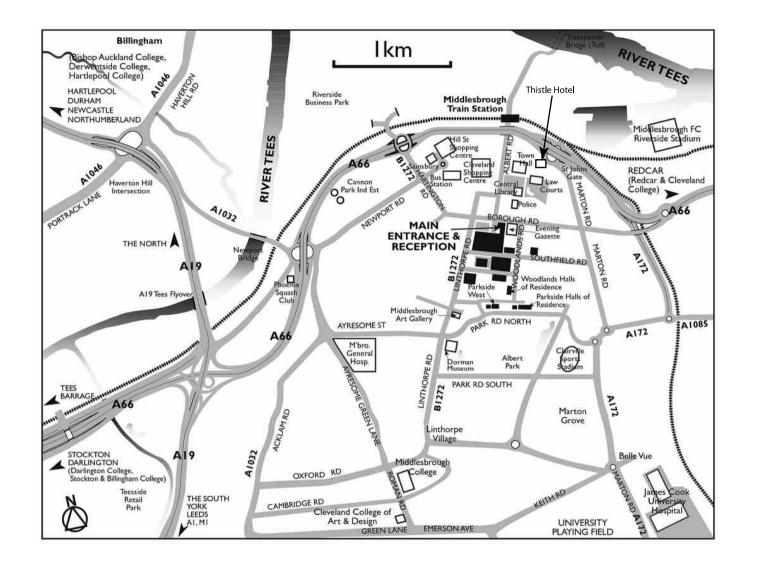
Middlesbrough Town Centre

The A19 and A66 pass within one mile of Middlesbrough. The University's main entrance and reception is at the intersection of Borough Road and Albert Road. Unless otherwise advised, all visitors should report to reception for information.



MIDDLESBROUGH TEES VALLEY TSI 3BA UK TEL: +44 (0) 1642 218121 FAX: +44 (0) 1642 342067 www.tees.ac.uk

REGIONAL MAP



Middlesbrough Town Centre

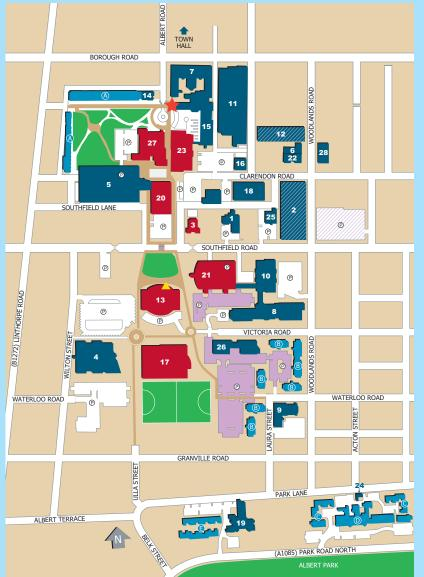
The A19 and A66 pass within one mile of Middlesbrough. The University's main entrance and reception is at the intersection of Borough Road and Albert Road. Unless otherwise advised, all visitors should report to reception for information.



MIDDLESBROUGH TEES VALLEY TSI 3BA UK TEL: +44 (0) 1642 218121 FAX: +44 (0) 1642 342067 www.tees.ac.uk

MIDDLESBROUGH MAP

The Campus



- Main Entrance and Reception
- General Student Buildings

University Buildings

- I Aurora Building
- 2 Centre for Creative Technologies (Due for completion Aug. 2007)
- 3 Centre House (CH)
- 4 Centuria Building (H)
- 5 Clarendon Building (CL)
- 6 Cleveland House
- 7 Constantine Building (C)
- 8 Europa Building (including Centre for Enterprise)
- 9 Fitness Centre (SETC)
- 10 Greig Building (G)
- II Innovation and Virtual Reality Building (IC)
- 12 Institute of Digital Innovation (Due for completion Aug. 2007)
- 13 Learning Resource Centre (LRC)
- 14 Meteor Building
- Middlesbrough Tower (M) (University Main Entrance and Reception)
- 16 Minerva Building (N)
- 17 Olympia Building (OLY)
- 18 Orion Building (CE)
- 19 Parkside West Offices (PS)
- 20 Student Centre (SC)
- 21 Students' Union and Refectory Building
- 22 Tangram House (T)
- 23 The Brittan Building (BRT)
- 24 The Little House
- 25 University House (UH)
- 26 Victoria Building (VR)
- 27 Waterhouse Building (W)
- 28 18 Woodlands Road

Halls of Residence

- A King Edward's Square
- B Woodlands Halls
- D Parkside Halls

P Student Car Parks

- E Parkside West Houses/Flats
- C Parkside East Houses/Flats

University Car Parking

- P Staff Car ParksP Pay & Display C
 - Pay & Display Car Park (Under development 2006)
 - Central North/South Pedestrian Routes
 - Campus Security